New Urbanism 202:

Implementing Form-Based Codes



May 17, 2007
Bill Spikowski --- Spikowski Planning Associates

Purpose of a form-based code:


To carry out a physical plan for a place

START WITH:

• an elegant urban design plan

CREATE:

 An easily understood code, customized for the community's idiosyncratic review process



Form-based code:

- Regulating plan
- Building form standards
- Public space standards



. zon

- Zoning districts.
- Variances
- Subdivision regulations

Conventional code:

Sign regulations

WHEN DOES CODE-WRITING BEGIN?

- Sometimes months or even years after completion of the physical plan
- But ideally it begins while the plan is still being prepared

THE BAD NEWS:

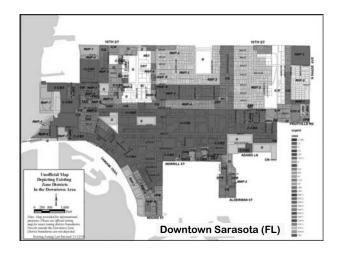
To reform the existing code, SOMEONE has to thoroughly understand the existing regulatory scheme...

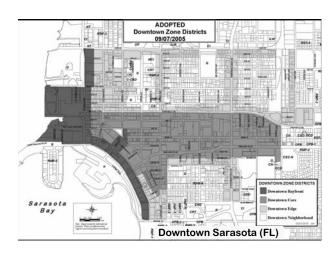
Types of links between form-based codes and conventional codes:

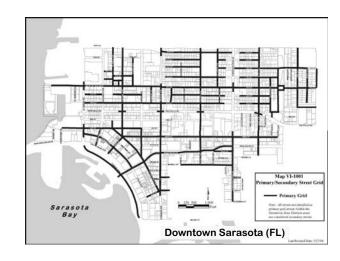
- 1. Mandatory form-based code
- 2. Optional (parallel) form-based code
- 3. Floating zone form-based code (Planned Development / Planned Unit Development)

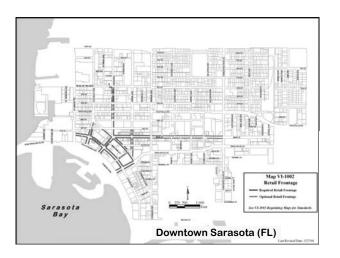
1. Mandatory form-based code:

- · Compliance is never voluntary!
- Replaces many aspects of the previous code
- May replace existing zoning, or may span existing zoning districts







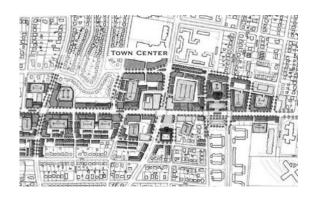


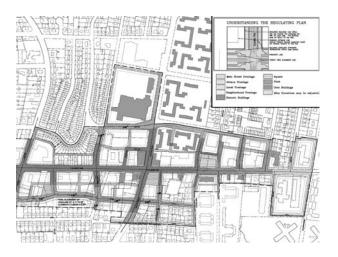
	SUMMARY OF I April 2003 8							
	SmartCode	01-ZTA-04 Downtown Zone Districts						
1	Model code that can be applied from Sarasota to Scattle.	Downtown Districts are specifically tailored Sarasota based on the principles identified in the SmartCode and The Lexicon of New Urbanism.						
2	Format does not "fit" with the Sarasota's existing Zoning Code format.	Format revised to fit into existing Zoning Cod						
3	New terminology and definitions introduced.	Existing terminology and definitions retained where possible. Where necessary, some new terminology introduced and some existing definitions modified.						
4	Project approval, "warrant and exception" and appeal process defined with little detail how the process will work.	A major change provides more precise detail how projects are approved; "adjustments" to standards granted and appeals of administrative decisions are made.						
5	Use categories relatively ambiguous.	A major change includes more precise definition and regulation of allowed uses.						
6.	Some development standards changed with each edition.	Differences among various editions of the SmartCode and The Lexicon of New Urbanium reconciled and tailored to the City of Sarasota.						
7	Application of "recommended" retail frontages are not clear-cut.	"Recommended" retail frontages changed to "required" retail frontages.						
8	Application of "recommended" areade frontage type is not clear-cut.	Some "recommended" areade frontages changed to "required" areade. Required shopfront and awning, gallery, and areade frontage types prescribed for other required retail frontages.						
9	Requirements for terminated vistas, podestrian passages, and civic reservation sites are not clear-cut and create "taking" (property rights) issues.	Deleted requirements for terminated vistas, pedestrian passages, and civic reservation sites.						
10	Maps not parcel specific.	Maps are parcel specific.						
11	Street and streetscape standards conflict with Engineering Design Criteria Manual (EDCM)	Street and streetscape standards included within Engineering Dovign Criteria Manual (EDCM).						

2. Optional (parallel) code:

- Compliance is always voluntary
- <u>Supplements</u>, but does not replace any aspects of the previous code
- May replace existing zoning or span existing zoning districts

Columbia Pike, Arlington (VA)





- Adopted as a optional (parallel) "overlay zone"
- Use of this code is encouraged by density bonuses
- Additional incentive: a streamlined approval process


Columbia Pike, Arlington (VA)

3. Floating zone code:

- · Compliance is usually voluntary
- Supplements, but does not replace any aspects of the previous code
- <u>Always replaces</u> existing zoning, but only <u>on request of the landowner</u>

- · Operates as a zoning district, similar to a PUD
- Can be applied to parcels from 40 200 acres
- Must contain residences, shops, workplaces, and civic gathering places
- · Hierarchy of streets and a disciplined edge
- Graphic format illustrates use, land allocation, building lots, street design, and parking

Miami / Dade County TND District



(1) LAND USE (2) LAND ALLOCATION (3) LOTS & BUILDINGS (1) General: Land Use (2) General: Land Allocation (3) Control Land Use (4) General: Land Use (5) General: Land Allocation (6) General: Land Use (7) General: Land Allocation (8) General: Land Use (8) General: Land Allocation (9) General: Land Allocation (9) General: Land Allocation (10) General: Land Alloca

ARTICLE XXXIIIH. TRADITIONAL NEIGHBORHOOD DEVELOPMENT (TND) DISTRICT

Sec. 33-284.46. Purpose and intent.

The TND District is designed to ensure the development of land along the lines of traditional neighborhoods. Its provisions adapt the urban conventions which were normal in the United States from colonial times until the 1940's. The TND ordinance prescribes the following physical conventions:

- (A) The neighborhood is spatially understood and limited in size.
- (B) Residences, shops, workplaces, and civic buildings are interwoven within the neighborhood, all in close proximity.
- (C) A hierarchy of streets serves equitably the needs of the pedestrian, the bicycle and the automobile.
 (D) Carefully placed civic buildings, squares, and greens reinforce the identity of the neighborhood.
- (E) Spatially defined squares, parks, and greens provide places for social activity and recreation.
- (F) Civic buildings provide places of assembly for social, cultural and religious activities, becoming symbols of community identity through their architectural clarity.
- (G) Private buildings form a disciplined edge, spatially delineating the public street space and the private block interior.
- (H) Architecture and landscape respond to the unique character of the region.

Where the terms, design criteria, development parameters, and review procedure contained herein conflict with those provisions provided elsewhere in Chapter 33, the provisions of the TND shall apply

(Ord. No. 91-41, \S 1, 4-2-91; Ord. No. 99-82, \S 1, 7-13-99; Ord. No. 03-47, \S 1, 3-11-03)

Miami / Dade County TND District

example site



Sarasota County Government

key principles

A densely **interconnected street network**, dispersing traffic and providing convenient routes for pedestrians and bicyclists.

High-quality public spaces, with all building facades having windows and doors facing tree-lined streets, plazas, squares, and neighborhood parks.

Compact development, creating a walkable urban environment and conserving land and energy through reduced automobile usage and advanced techniques such as stormwater infiltration.

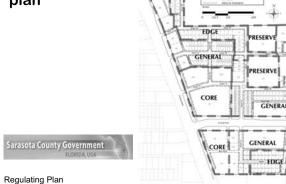
Diversity not homogeneity, with a variety of building types, street types, open spaces, and land uses providing for people of all ages and every form of mobility.

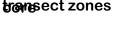
Resilient and sustainable

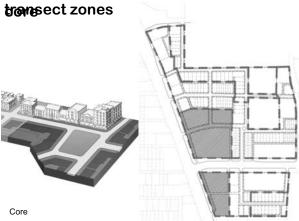
neighborhoods, adaptable over time to improved public transit and to changing economic conditions.



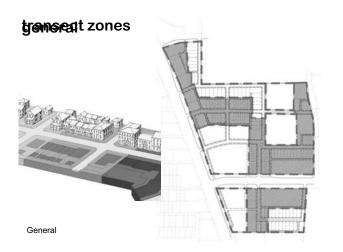
proposed regulating plan

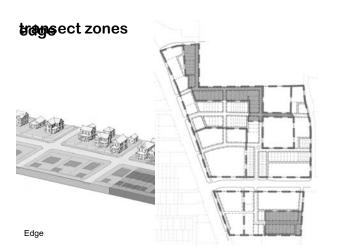


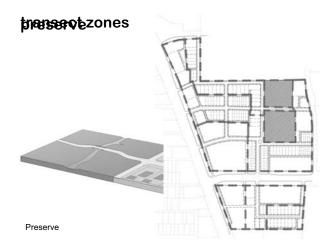








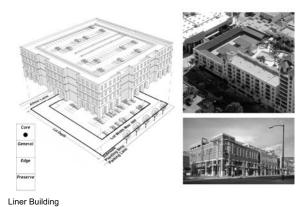




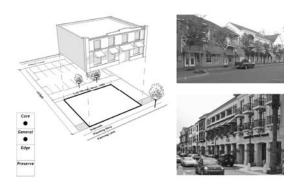
metypefold types



metypeflot types



metypefold types

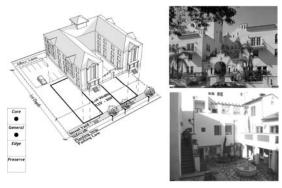


Mixed-Use

metypefold types

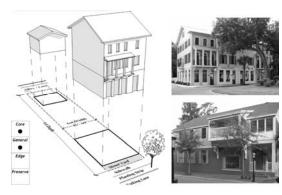


menuofot types



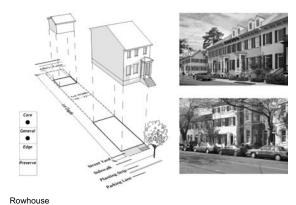
Courtyard Building

metypeflot types



Live-Work

metypefold types

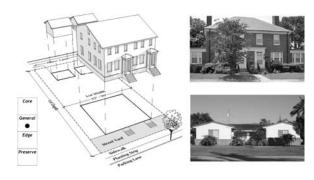


metypeflot types



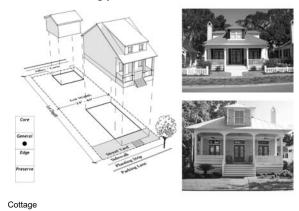
Apartment House

menu of lot types

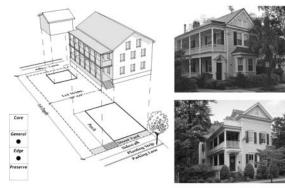


Duplex

menu of lot types



menu of lot types



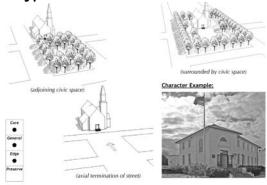
Sideyard

metypefolt types



House

metypefold types



Civic Building

menu of lot types



permitted uses

							TABL	L2							
	USE TABLE														
Lot Type	Single-family detached	Ino-family house	Cipper story? attached residential	Family Day Care Home	Adult Day Care Home top to 6)	Community Residential Home (see Section 5.3.2.b)	Guest house or accessory dwelling unit (see 5.3.2.a & d)	thrework unit (see SectionS.3.2.0)	Red and Breakfast	Transient accommodations	Aulic & Chic Die Cafegories dimbed to 5.2.4.a, b, c, d, b, g	ENTIRE ZONING DISTRICTS.	Commercial Neighberhood (CN)	Office, Professional and Institutional (OPI)	
Pedestal Building Lot			P	P	P	1.		P	P	P	P		5	.5	
Lined Building Lot			r	P	P	L.		P.	P	r	P		5	- 5	
Mixed-Use Building Lot *			pe.	p+	p+	L.		P	P.	P	P		:5	.5	
Apartment Building Lot			P	P	P	i.			P						
Courtward Suilding Lot				P.	P.	1.			P						
Live-Work Building Lot			P	r	P	t.	t.	P	p.:		P		5	5	
Rowhouse				P.	p.	- 6	1.5		P						
Apartment House Lot			P	r	P	i.			P						
Duples Lot		P				i.	1.		p.						
Coffage House Lot	P			p	p	L.	i.								
Sideyard House Lot	P .			p	P	L.	1.								
House Lot	P.			p.	P.	- 6	L								
Civic Building Lot							ı.								
Civic Space Lot											pre				
MORE	5.1.1.a	See Skine Ti	Section 5.	1.1.a.2)	Textorigie		poring d	ietrict Beled	at the top	of the col	allowable fo lates (see Sec Excliding sit	Tion 6.11	5.8	Si tor allo	-

menu of street types



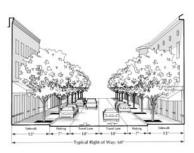


menu of street types

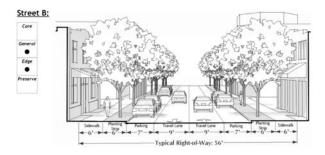


menu of street types

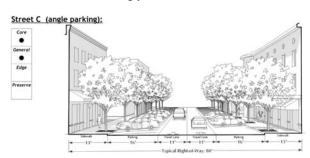




menu of street types




menu of street types



menu of street types



Movement type: free




Movement type: slow Movement type: slow


menu of street types



menu of street types



menu of street types



Movement type: slow Movement type: slow

Movement type: slow

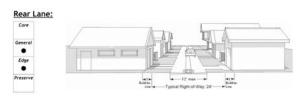
menu of street types

Road: Core General Edge Preserve

menu of street types



menu of street types



Movement type: free Movement type: slow Movement type: yield

proposed regulating plan



WHEN DOES CODE WORK END?

- Educate future code USERS as you educate yourself about their code
- Teach future code administrators the fundamentals of New Urbanism --give them the confidence and resources to administer the new code



Upcoming 101 Course in Fort Worth, TX: June 14-16, 2007 Form-Based Codes: FBCI Certification Program

For more information and for on-line registration go to our website at www.formbasedcodes.org or call Carol Wyant at 312/346-5942.



Regulating Plan

Sarasota County Government

Mandatory code:

Downtown Sarasota, Sarasota, FL: www.sarasotagov.com/Planning/DowntownCode/DowntownCodeHP.html

Optional (parallel) code:

Columbia Pike, Arlington, VA: www.arlingtonva.us/Departments/CPHD/forums/columbia/current/CPHDF orumsColumbiaCurrentCurrentStatus.aspx#

Floating zone codes:

Miami / Dade County Traditional Neighborhood Development (TND) District (Chapter 33, Article XXXIII(I)):

www.municode.com/resources/gateway.asp?pid=10620&sid=9

Sarasota County, FL:

www.spikowski.com/Sarasota.htm

